Reeds Cabins 9300 Hwy 119 Salem, MO 65560 \$1,300,000 18± Acres Dent County









SUMMARY

Address

9300 Hwy 119

City, State Zip

Salem, MO 65560

County

Dent County

Type

Recreational Land, Commercial, Residential Property

Latitude / Longitude

37.4564 / -91.6942

Taxes (Annually)

3556

Dwelling Square Feet

1580

Acreage

18

Price

\$1,300,000

Property Website

https://livingthedreamland.com/property/reeds-cabins-dent-missouri/34405/









PROPERTY DESCRIPTION

This amazing 18acre property is a very profitable campground and cabin business surrounded on all sides by Montauk State Park. Monta is a premier trout fishing park in the State of Missouri. The property has 18 rental cabins, 24 RV hookups, swimming pool, shuffle board court, pavilion and hiking trails into the park. A great tack store complete with inventory, a turnkey business with everything that you nee to open and start up your own business immediately, including tractor tools, lawn mower and laundry van. The 3bedroom, 2 bath home complete with a woodburning fireplace. This property is only available due to the owners retiring. If you have been looking for a business opportunity in the beautiful Ozarks, this property is the one. This is a must see!









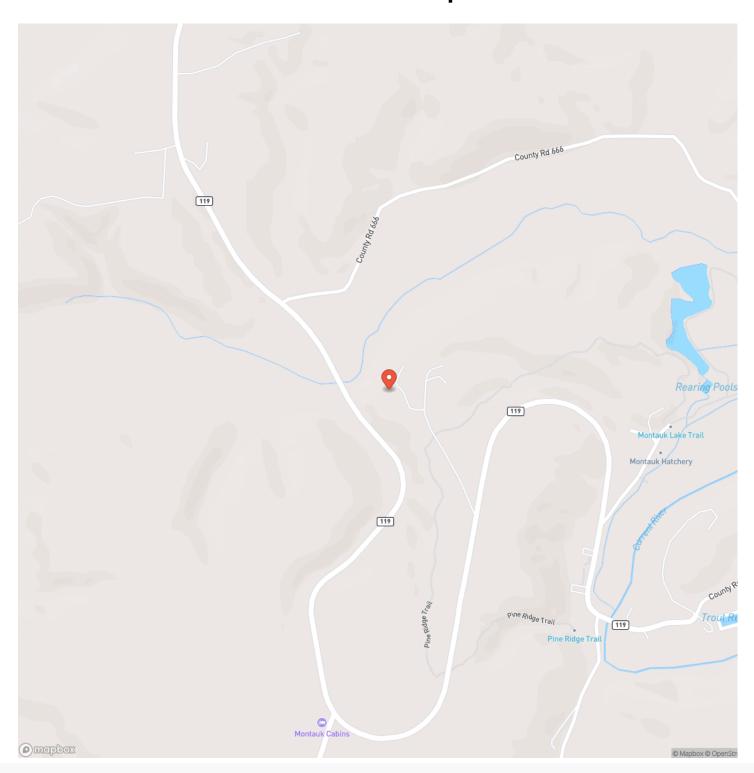






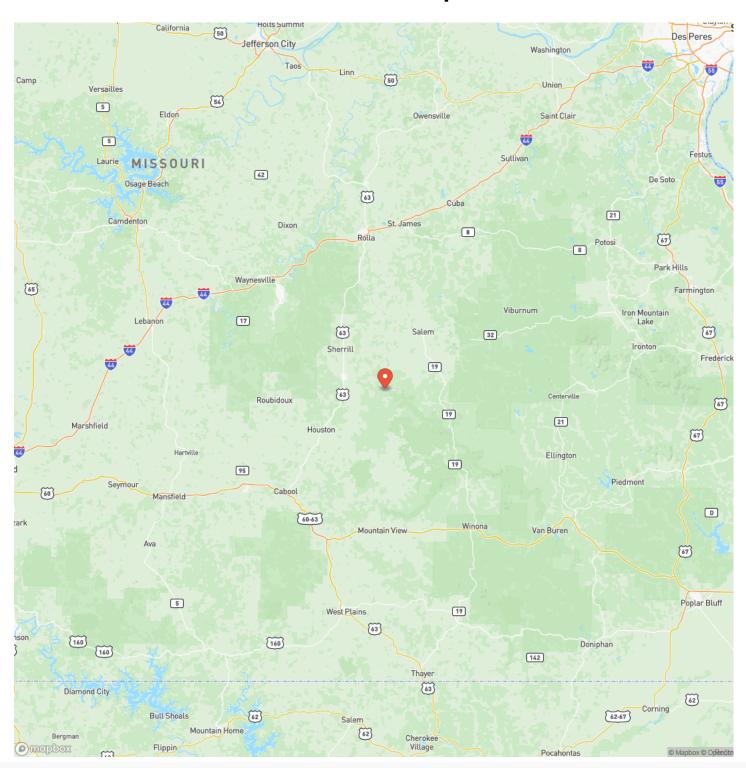


Locator Map



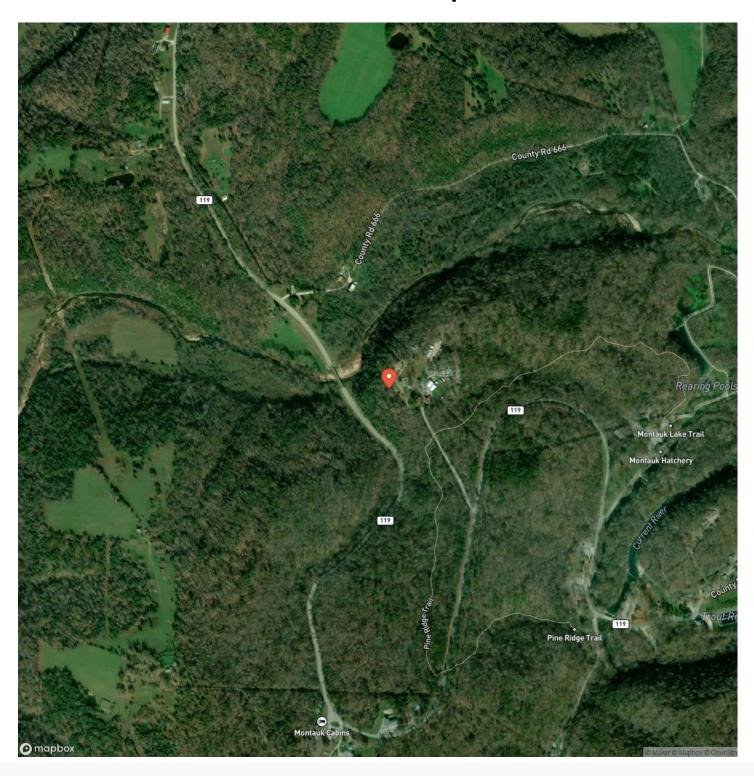


Locator Map





Satellite Map





LISTING REPRESENTATIVE For more information contact:



Representative

Jerry Hunter

Mobile

(573) 578-0717

Email

yourlandhunter@gmail.com

Address

21475 State Route M

City / State / Zip

Newburg, MO 65550

NOTES		



<u>NOTES</u>	



DISCLAIMERS

Information in this brochure is provided solely for information purposes and does not constitute an offer to sell or advertise real estate outside the states in which broker or agent licensed. The information presented has been obtained from sources deemed to be reliable, is not guaranteed or warranted by the agent, broker, or the sellers of these properties. This offering is subject to errors, omissions, prior sale, price change, correction or withdrawal from the market without notice. All references to age, square footage, income, expenses, acreage, carrying capacity, and land classification, etc. are approximate. Prospective buyers are chargeable with and expected to conduct their own independent investigation of the information and the property and to rely only on those results. Sellers reserve the right to acc or reject any and all offers without liability to any buyer or cooperating broker.

Maps are provided for illustration purposes only, the accuracy is not warranted. Parcels on interactive maps are not adjusted to match as backgrounds. This information is for reference purposes only and is not a legal document. Data maps contain errors. The seller and selle agent are making known to all potential buyers that there may be variations between the location of the existing fence lines and the lega description of the deeded property. Seller and seller's agent make no warranties with regard to the location of the fence lines in relations to the deeded property lines, nor does the Seller make any warranties or representations with regard to the specific acreage contained within the fenced property lines. Seller is selling the property in an "as is" condition, which includes the location of the fences as they exis Boundaries shown on the accompanying maps are approximate, based on county parcel data. The maps are not to scale. The accuracy o the maps is not guaranteed. Prospective buyers are encouraged to verify fence lines, deeded property lines and acreages using a license surveyor at their own expense.



Living The Dream Outdoor Properties 515 S. Franklin St Cuba, MO 65453 (855) 289-3478 https://livingthedreamland.com/

